

ROSE STREET DATA



Vast majority of cars travel 24 MPH



An average of 356 cars per day travel the street



Very few heavy trucks use street corridor



Other than the fatal crash in 2020, one reported crash in the system in the last 10 years.

Data Source: City Counts July 2021

ROSE STREET DATA



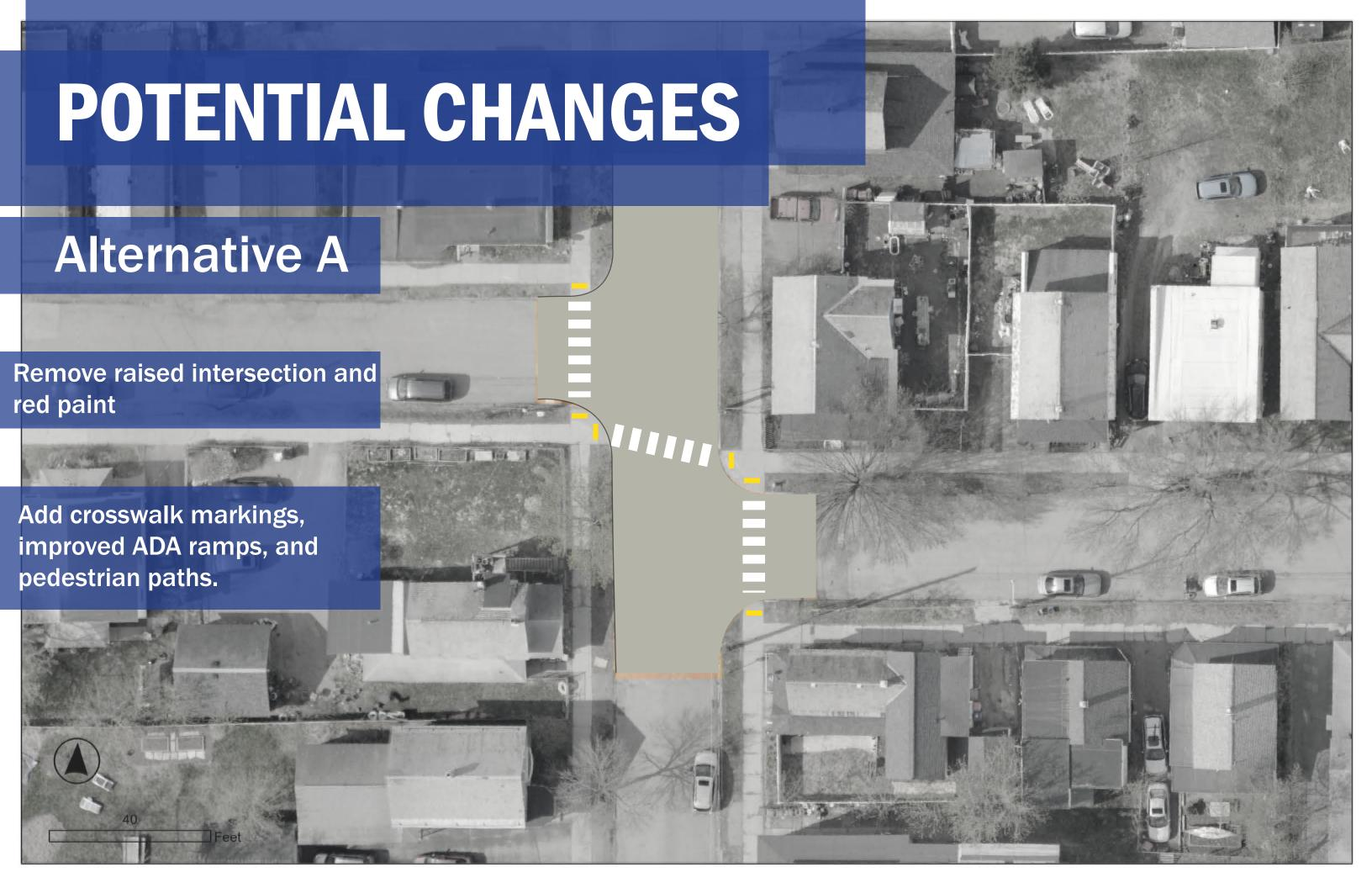






Based on this information, Rose St. DOES NOT meet 2020 Traffic Calming Manual criteria for any additional traffic calming measures.

Rose St. DOES qualify for neighborhood enhancements and for the replacement of existing traffic calming measures.



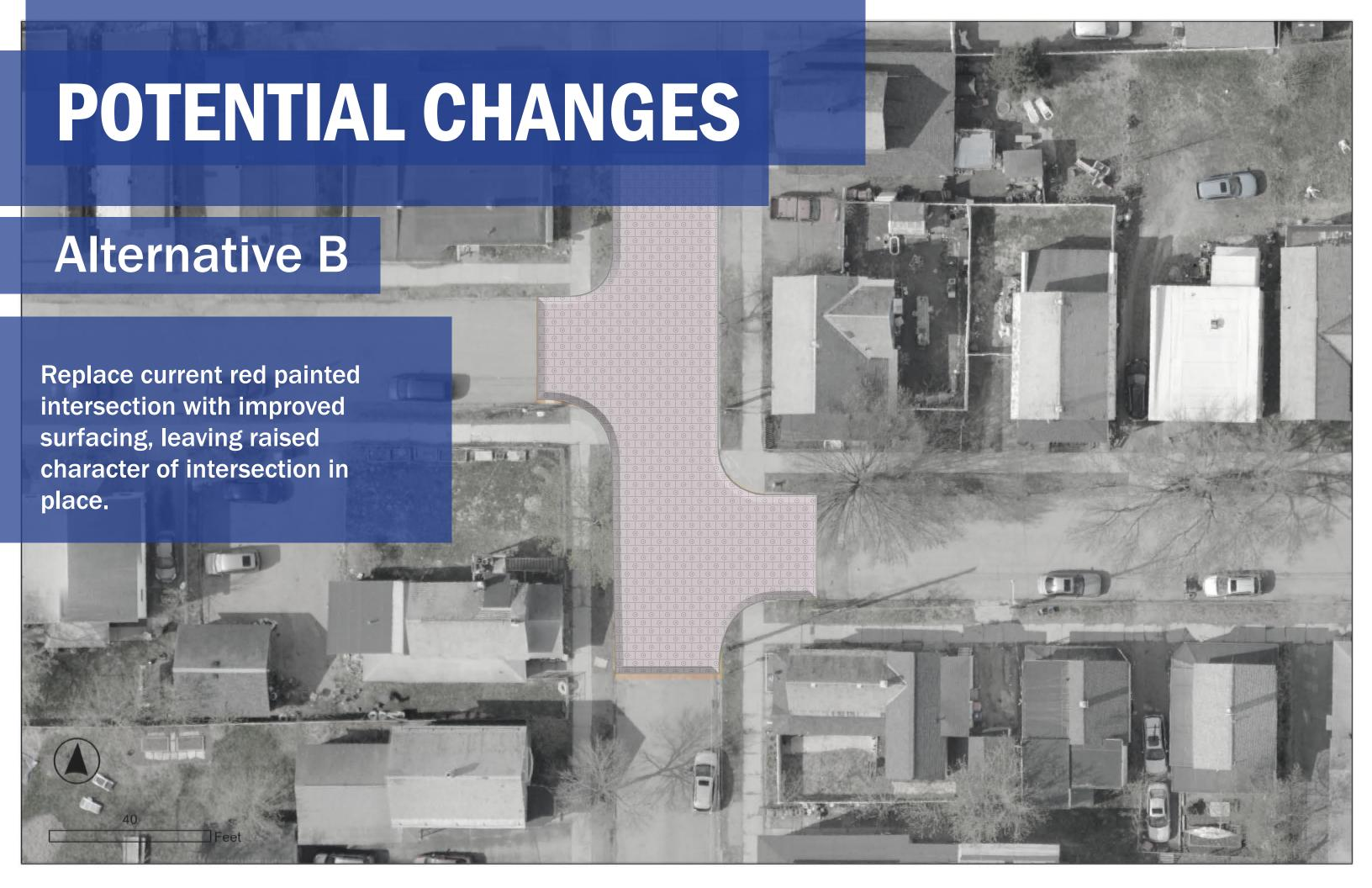
POTENTIAL CHANGES

Alternative A

Remove raised intersection and red paint

Add crosswalk markings, improved ADA ramps, and pedestrian paths.



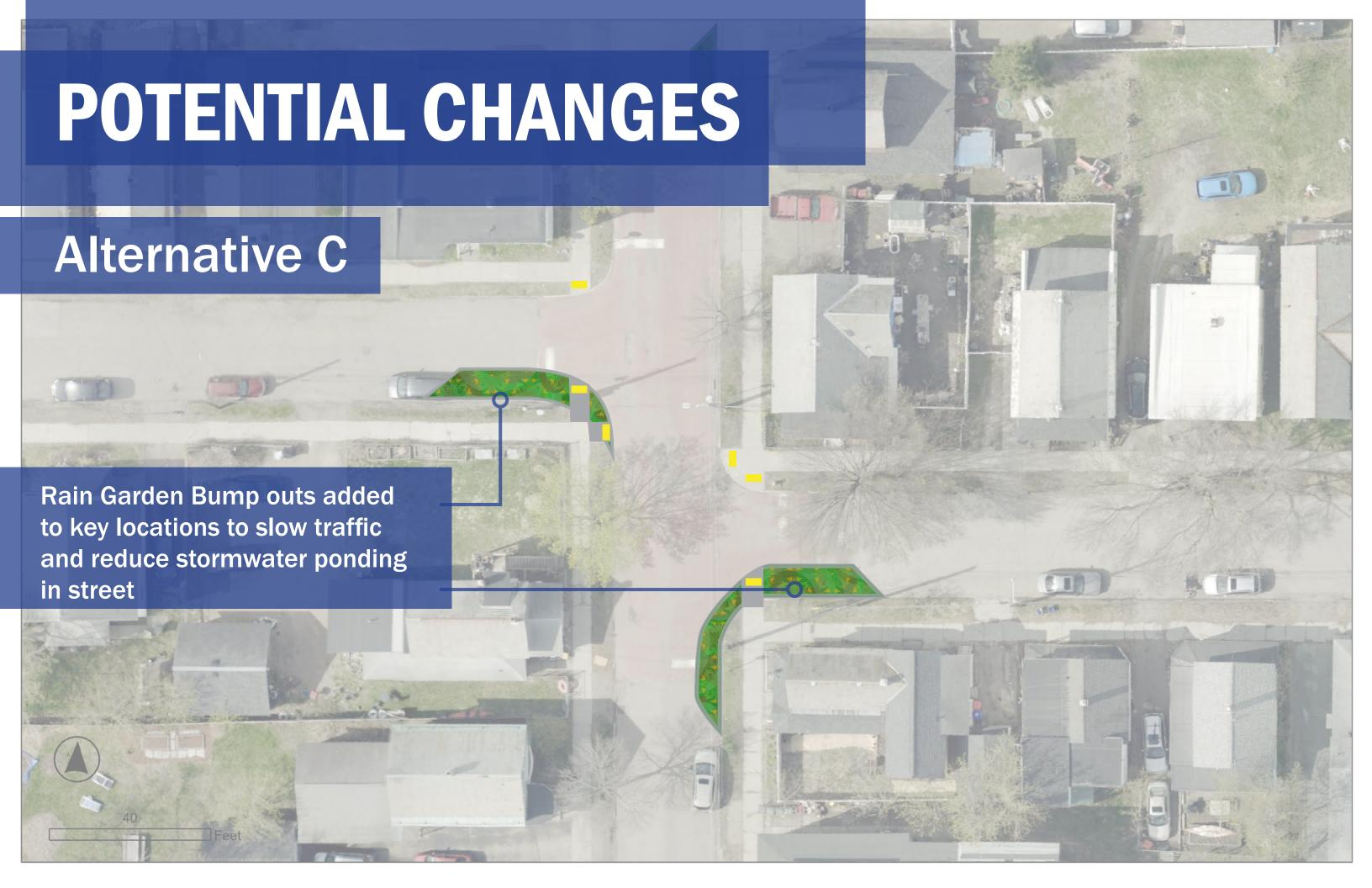


POTENTIAL CHANGES

Alternative B

Replace current red painted intersection with improved surfacing, leaving raised character of intersection in place.





NEIGHBORHOOD ENHANCEMENTS



YOUR THOUGHTS?

Keep Raised Intersection?

Remove Raised Intersection?

Maintain Pedestrian Crossings?

Enhance Pedestrian Crossings?

Neighborhood Enhancements?

What are we missing?

