

planBTV: South End Community Workshop

Notes from the Opening Workshop: Exploring Possibilities

On Wednesday, Feb. 11, over 70 community members participated in the planBTV: South End Opening Workshop. This event focused on exploring possibilities for the future of the South End. Three Vision Plans (available at www.planbtvsouthend.com) featuring different ways of thinking about the South End's future were presented to spark discussion among community members and fuel thinking about what the future might hold.

Working in five groups, workshop attendees reviewed the Vision Plans and talked about:

- What within each Vision Plan they liked
- How they would improve each Vision Plan (e.g., what's missing?)

Each groups' comments were recorded on flipcharts, and are provided in the pages that follow. These comments, along with other comments received over the course of the 3.5 day Community Workshop, shaped the "synthesis vision" that emerged by the Workshop's end. The "synthesis vision" incorporates elements from each of the Vision Plans, as well as ideas contributed community members, and can also be found at www.planbtvsouthend.com (see Closing Workshop Presentation).

VISION ONE: Current Trends Extended

V.1-11KE

Sidewalks, wossings - Safety V Lile SCABA OFFATK L'FEITY PE


- · creative uses of open
- anything to help the connection to the lake
 - · continuous bike paths
 - · more + ronspartation connections
 - · organic growth V+ authentic attractiveness

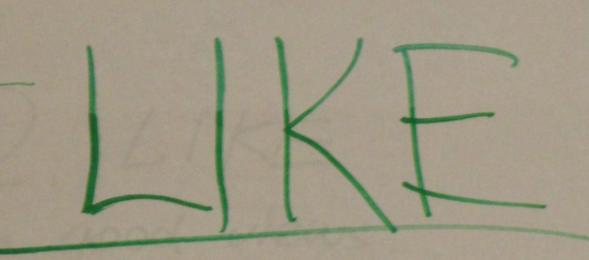
· Keep current zoning how to ensure the essential Feeling of the SE stays · Keeping artinwalkable spaces · affordability (rent, etc.) · CO-operatives [MPROVE) · bronding 95 arts district

hite not dramatically different 2 story bldy - where currently I
green roofs walking
walkways - connections to lake Myes adding streets - walking streets break-up more sidemalks - comembres trans. imprinements for pedestrian Conider-Hun ormed land to bouge canal trails paths along Bauge Canal nothing - similar to innov, center

Vision 1 -Like-light touch - Allaus organic development - More wild spaces-Keep BCasis -Slow incorporation of change - #like the ped/bike connection - more connection from path to neighborhood - woold like ped both in middle of BC - like reuse of older buildings - new buildings should be well be given

- improbe lighting along Pine St on west side-feels unsafe -solar lighting -something artistic - improved stormwater management w/ climate change=more flooding - lakeside + Pine intersection floods = tern into wetland Conty! - Add sidewalk on Industrial Parkway





- More Streets
- new Harefront
 - · current trend, existing characters
 - · current trends
 - o preserve arts hub
 - o tradition of the area
- · View dealer com
- o side nack / Bibe path/pedestnian

DISTRE IMPROVE

- · no housing in arts hub
- · shuttle bus more, more parking garage, improve public transf
- · for people in south end to commute
- o tailyard
- · up grade art proces on Pine Street
- o concerns of traffic

-public transportation 1 spine - specific transit line a place for people on Champ. Parkway to Park -> structured parking - bike path connection over trailroad - More user friendly bike path connection e Lakeside - more connections - byffered bike lanes, less parking - ISSUES WITH Trains - More access to park -> N/s connections - like: Bike path in front of Blodgett - Presences character of South End

VISION TWO:

Creating an Enterprise Village and Destination Park

JOBBY? VISION VILLAGE LIKE Liber Villegel · retail, food serving the neighborhood · transforming "wasteland" space · potential housing in empty parking lots of · reping resources like buses in current residential areas · love to seemore shuttles to Pine Street

· parks make more useful & connections Let the city is very segregated Parks should be managed w/a light touch... wildlife concern · would not want to see Blodgett Beach developed · job training program + other services For himeless

"adding East-West connectors

· water transit would be cool

· "green" employers should consider their employees who smoke need space · building height cuts down an landscape... we should heep them low · dealer. com nueds parking facility
· not enough connectivity between urban hubs
parks etc. Organic Vision 2 5-6 Story in fill - mixed used on site some like 3 story)
balance industrial (some like 3 story) - like releg nighest & best use for Blodgett-residential
access to write Beach-connect bite both Connectority of grown space - enhanced Engelsky Brook - connected - enhanced expand studio/gallery - 1/w - shared space - non-profit Battery / Pine - Bike / Red only Companion of taken of mobile studios along here / clease program autos true tais from water maneral ment - rain water water maneral above grown aware of water coming they comberland from Work W/hature into management cedere ground, maintain enterprise zone fû job creation to SE better EW convectiety

Bage (anal focused an nature - he steric interesting it is - afrat is has
story wheel nature date tran it reclaimed - now key it is - afrat is has
Year rand parks building (rectives) - skate park model lakeside view concern - 4/5 story - not affordable
addit levels of density in residencial areas (I've around enlapsese zone
no using for people working in district not in) affordable vousing - Cencemage accessing blog more development ineach invess housing density - each band owner development ineach property (uban village compets a has property center likes addit street village more gallery, art space food coop - in urban center mage name - no enterprise of gathling multi-use - mixed / central gathling multi-use - mixed / central gathling affect of cooplyments reduce carrier affendable space - from living space to place of cooplyments reduce carrier affect space from housing - access for energine white Beach part - more park than housing - access for energine white Beach part charge nane - no enterpuse village Public transit - Shattle box to bung people in - pkg loks to inlucept traffic maker space on waterfrant in Blogett Park in way in satelete pkg maker space on waterfrant in Blogett Park

Visiona - like park idea in BC w - connection - fear of gentrification w/ VIllage would love to see grocery/ coop in the village - in/ good access - Can school sustain more housing? -hoosing affordability is important

- live, work, play in same
heighborhood = GHCs reduction

- build quality heldesigned
buildings

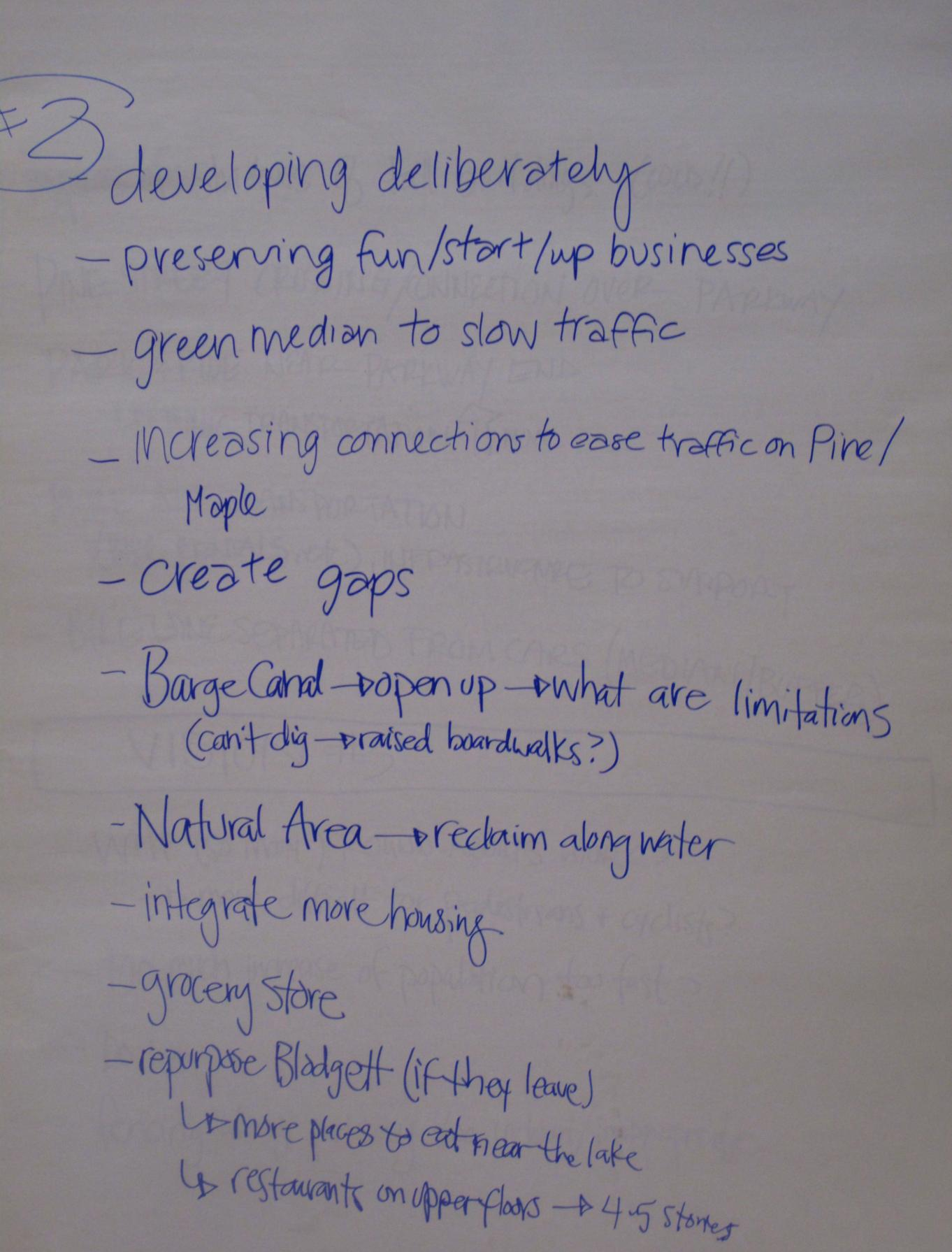
- park in BE = mental health
benefits

2. LIKE

- · good views
- · redirect traffix
- · Barge Canal redevelopment (1)
- · Barge (anal _
- · loft space, preserving invastrial heritage

IMPROVE

- . traffic on Pine St.
- · Housing in urban Enterprise VI Mage



- -impacts of Shadows & fall buildings (cous!!)
- PINE STREET CROSSING/CONNECTION OVER PARKWAY
- PARKERIDE NEAR PARKWAY END 42 PUBLIC TRANSPORTATION 97 More
- MORE ALT. TRANSPORTATION

 (BIKE RENTALS, etc.), INTRASTRUMET TO SUPPORT
 - BIKE LANE SEPARATED FROM CARS (MEDIAN/BUTTER)

VISION THREE: Pine Street Corridor Reimagined

VISION 3: PINE ST. CORRIDOR

LIKE

- · gas tanks gone
- · roundabats but only mud 1 or 2
- a encourage s slow + steady traffic
- · more visible arts corridor v · ... but it should extend naturally

gozen" employers shewed consider their


- · pochets of land close to the lake for mixed developing
- · moving housing away from
- · More support for SEABA
- . too much emphasis on the arts
- · more social services
- commercial residential an top encourages vibrancy
 - · walkable entry to park via Pine St.
 - · public swimming pool, recreation
 - · but not "logical" for residents
 - Do we want to be like Church St.?

Vision 3 Duit like rand-abouts
Blodgett site park - public bldg enjoy - year sand public bldg Four on pky a Pine focus - walkway, mue transit, engaging, mane/(cossello)
for all moder - places to sit, creating experience - parter places Bike path following lake edge Creening of street around Great Harnest keep om wildness Not cookie cutter parks - naturalized - Shade hake new acceler-connection by to Colohan park

pulls you in people-not cass opened up gateway acts city wide conversation demuistretin of size 4 scale of rondabout no minimum requirements. Housing space thyous abusiness not retail preserving space thyous abusiness afferdable for small business Pelseve hist Theskry modular infill, wers ital Rethink ad hop-more sours on autists Tour buses (trolley) Distinction elevator

bridge - elevator Continue to use places at 339 Pine Infill-more connectal-not housing not resid new type of aossing coorda- arts-include school Mix match emphais N/S corridor Walking torn of neutage rail RR museur oh 359 Back postrón encomage all 40415, tourism, along l'orvidor

Vision3 -like the connection through the railyard - like the numabouts -Slows traffic + better ped/ like mid-block crossings bite *Keepthem - like the extension of Partonas north of Lakeside - like bitte bath on Blodgett property



- Keeps character= expands on it - not opposed to housing o design is Important not sterile déva - like ped/bike features in this vision park cars + bring poople on ouses - improve bus lengthot service - like tree canopy along Pine

VISION #3

- Will (so many) ROUND-ABOUTS WORK>
- to more difficult for pedestrians + cyclists?

- too much increase of population too fast?

- Do less

- Fencing along partway too urban/inappropriate

3. LIKE

- · access to LAKE
- · BIKE PATH
- · multiple connections to PKWT
- · emphasis on Pine Street.
- · View to Battery Street through Barge (ana)
- · variety of Burlding height
- o entry to Park
- · maintain artist work/Line space IMPROVE
 - · traffic on Pine
 - · roundabout concerns
 - · roundabout pedestrian safty/bike safty
 - . de sign of roundabout
 - existing Arts Hub reinforced

#3 - limited access highway inappropriate - Blodgett space: low rise live/work : publicuse : honsing/math/multi-use/medium-vise : diversity of activities : community power / green house/year round - Develop small green spaces and open up bigger green space to trade development (concentrated) for open space